UNITED STATES DEPARTMENT OF THE INTERIOR NATIONAL PARK SERVICE

NATIONAL REGISTER OF HISTORIC PLACES INVENTORY -- NOMINATION FORM

FOR FEDERAL PROPERTIES

ORN	oogreege.	gegengery	4000	4484	770	777	120,000	·	in district		100				***
3 9 1 3 9 3 1		8 2 S 1 3				1000			11	100	1.	(j. e	15,500	in a lite	
		od money			200	89.93°	9909	2010	900	2007		1.77	3000	Orac A	
8.335.335.38		100000	Burke	000	Mod .	90 a 1	2000	e Propin	ar Life	de	9.7	10.00		12.77	
	70.77	7.00	260,76	O 80	200	4.77	77.00	$m \cdot 6$	V.1. 0	OWN I	60 L.	100	i mari		199
45-6.600000	09/07/23/2	0.70099	1000	430.0	elleria e		NO 7	W. C.	100	1000	200		00/1	- 50 A	Z. C.
	800 S 3	3 343	V#2 2	340	-	. 2. 6	1.2	100	3	S 6 11	- 495	1000	180	1 700	6. N.
			MΔ	5.3	Y (0)			. d 300	4.4	100		16.5	10.33	ti eve	22
RECEI			14.23	Prof.	•	- Y. K.	. 1			100		0.825		2 To 1	ZZ
		1000	20.55	1 X	-	1000		. w			6.000	0.00	, . N. i	11.0	100
3/4/35	12.07		97	·		A 7	11/10	7.00	0000	1,000	2.00	2717	. Y 37	20.00	1.2
2. TS27 (CD)	100	2. 80 8	038 M	7.73	· /" -		5.00	1.11	120	er in		30.5	23.00	100	0.17
0.000,000	252730	100000	9000	i. Di	1. 1.1.1	100	,500	11 West		- ,~~	2000	100	· .	1 1 9	99.34
adalisti kani il	ko bilindi.		: 2004 -	79 ° 14 ° 1	. 707	37.5	5 S			100	15.7	10.00	arganie.	Sec. 1999	9.7
TATE			100	1910.4	e. e.	4. 75.4	1. 1		1,100,0	1.250	C. C.		- 9		5 A.

SEE I	NSTRUCTIONS IN HOW T TYPE ALL ENTRIES (S
1 NAME				
HISTORIC	Daniel Tilden hous	e		
AND/OR COMMON	Daniel Tilden house	e		
2 LOCATION		·		
STREET & NUMBER	2325 Stine Road			
CITY, TOWN	- 2323 DETIC ROAD		NOT FOR PUBLICATION CONGRESSIONAL DISTR	UCT
	Peninsula	VICINITY OF	14	-
STATE	Ohio	CODE 039	county Summit	CODE 153
3 CLASSIFIC	ATION	`		
CATEGORY	OWNERSHIP	STATUS	PRES	ENT USE
DISTRICT	XPUBLIC	X_OCCUPIED	AGRICULTURE	MUSEUM
X_BUILDING(S)	PRIVATE	UNOCCUPIED	COMMERCIAL	PARK
STRUCTURE	ВОТН	WORK IN PROGRESS	EDUCATIONAL	PRIVATE RESIDENC
SITE	PUBLIC ACQUISITION	ACCESSIBLE	ENTERTAINMENT	RELIGIOUS
OBJECT	IN PROCESS	_XYES: RESTRICTED	X GOVERNMENT	SCIENTIFIC
	BEING CONSIDERED	YES: UNRESTRICTED	INDUSTRIAL	_TRANSPORTATION
4 AGENCY			f the Interior	OTHER:
REGIONAL HEADQUA	RTERS: (If applicable)	United State Midwest Regi	s National Park S on	ervice
STREET & NUMBER	-	1709 Jackson	Street	
CITY, TOWN			STATE	
		. vicinitQmaha	Neb	raska 68102
5 LOCATION	OF LEGAL DESCR	IPTION		
COURTHOUSE. REGISTRY OF DEEDS, E	Summit County Au Summit County Of			
STREET & NUMBER	Bulling Country of	rice of Deeds, Tr	ansfers, and Conv	eyances
,	175 South Main S	treet		
CITY, TOWN			STATE	
	Akron		Ohio	44308
6 REPRESEN	TATION IN EXIST	ING SURVEYS		
TITLE Combin	ation Atlas Map of S & Moffett, 1874)	ummit County (Ph	iladelphia: Tacka	abury,
DATE 1874		FEDERAL	STATE **COUNTY LOCAL	
DEPOSITORY FOR SURVEY RECORDS	IInd			
CITY, TOWN	University of A	kron Archives	STATE	
	Akron	•	Ohio	

CONDITION

CHECK ONE

CHECK ONE

__EXCELLENT

__GOOD

XFAIR

__DETERIORATED

__UNEXPOSED

__RUINS

__UNALTERED

X ORIGINAL SITE

___MOVED

DATE

DESCRIBE THE PRESENT AND ORIGINAL (IF KNOWN) PHYSICAL APPEARANCE

The Daniel Tilden house is a large, two-story, wood-frame residence constructed in the Victorian eclectic style popular throughout the country in the latter part of the nineteenth century. The original portion of the house, constructed in 1872, consists of a cruciform plan which is echoed in the cross-gable roof. The existing kitchen was added to the northeast corner of the original structure in 1888; this single-story addition has a modified gambrel roof. In the 1950s a garage was added to the north of the kitchen addition; the garage has a gable roof with two dormers on both the east and west elevations. A screened-in porch was added to the southeast corner of the building, probably at the same time that the garage was constructed. There is a full basement under the entire structure, except for the garage.

The roof of the house is slate. The original portion of the building features a subtle imbrication of alternating rows of rectangular and hexagonal slates; this decorative pattern of roof slates is repeated in the 1888 addition. Asphalt shingles cover the roof of the garage. The exterior of the entire structure is covered with horizontal coved shiplap siding. The foundations of the house are large blocks of coursed sandstone; the garage foundation is concrete.

The windows on the body of the original structure feature highly decorative pedimented window hoods which include incised scrollwork. Similar window treatment is also found in the 1888 addition; this ornamentation may very well have been re-used from the windows on the original building which were obscured by this addition. These windows are equipped with louvered shutters. The south, east, and west gable ends are sheathed in vertical boards at the attic level and contain a pointed arch window at that level. These three gables are trimmed with wide bargeboard with incised scrollwork, the overall form of which frames and echoes the pointed arch attic window. This bargeboard includes exposed stick work and drilled brackets. The south gable contains a two-story bay which is terminated at the roof line with exposed diagonal stick work and panels of incised scrollwork. The north gable, which faces away from the main road, has no ornamentation or fenestration.

With the exception of the additions mentioned above, the interior plan configuration has not been altered. Each doorway and window is framed in an elaborate casing of decorative white oak. The wood is purported to have been cut from the site, sawn in Cleveland, and then carved back on the site. The bases of many of these massive casings feature hand-carved and wood-burned depictions of natural scenes (birds, flowers, etc.) no two of which are identical. Much of the original door and window hardware also remains throughout the house.

8 SIGNIFICANCE

PERIOD	AF	REAS OF SIGNIFICANCE CH	ECK AND JUSTIFY BELOW	
PREHISTORIC	_ARCHEOLOGY PREHISTORIC	COMMUNITY PLANNING	LANDSCAPE ARCHITECTURE	RELIGION
1400-1499	ARCHEOLOGY-HISTORIC	CONSERVATION	LAW	SCIENCE
1500-1599	AGRICULTURE	ECONOMICS	LITERATURE	SCULPTURE
1600-1699	XARCHITECTURE	EDUCATION	MILITARY	SOCIAL/HUMANITARIAN
1700-1799	_ART	ENGINEERING	MUSIC	THEATER
<u>X</u> 1800-1899	COMMERCE	EXPLORATION/SETTLEMENT	PHILOSOPHY	TRANSPORTATION
1900-	COMMUNICATIONS	INDUSTRY	POLITICS/GOVERNMENT	_OTHER (SPECIEV)
		INVENTION		

SPECIFIC DATES Original construction: 1872
Additions: 1888, 1950s BUILDER/ARCHITECT unknown

STATEMENT OF SIGNIFICANCE

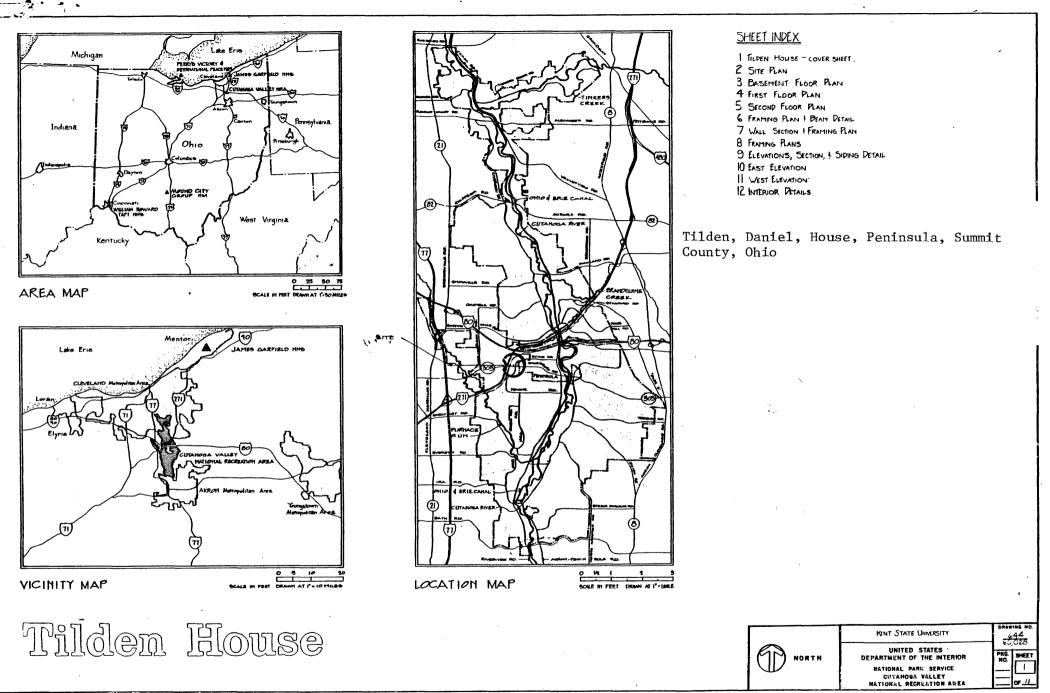
The Daniel Tilden house is architecturally significant because it is a rare surviving example of Victorian eclectic architecture. Although the general style of the building was fairly common in the area in the 1870s, the high quality and level of the interior detailing is exceptional. The fact that the house has remained largely unaltered and that the interior and its outstanding woodwork and hardware have not been changed truly distinguish this structure from others of its genre.

Daniel Tilden was born in 1790. In 1832, he married Nancy Mather who, in 1836, gave birth to their only child to live to maturity, Daniel W. Tilden. By 1860, Daniel Tilden had acquired the 245 acres of land in Boston Township where he would later build this house and operate a successful dairy farm and cheese business. In 1873, this cheese business was named the Boston Union Cheese Company. With the death of his father in 1881, Daniel W. Tilden inherited this property and the cheese business, which he sold the next year to the Cassidy and McNeil Cheese Company.

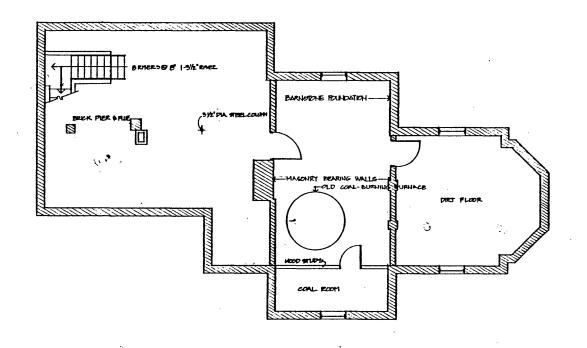
Apparently, operation of this dairy farm and cheese business was quite profitable for the Tildens. In part, this success is reflected in the outstanding architectural qualities of their house. There were several dairy farms in the Cuyahoga Valley during the latter half of the nineteenth century, many of which remain to this day. Few, if any, however, were built with the same regard to design, attention to detail, or quality of craftsmanship as was the Daniel Tilden house. The area farmhouses of that period were simpler structures, which lacked the high quality of materials, degree of ornamentation, and overall design found in the subject property. Thus far, no other structures have been identified in the Cuyahoga Valley which share the significance of the architectural execution of the Daniel Tilden house.

Auditors Tax Duplicate Records, Summit County Au	ditors Office, 175 South Main, Akron, OF
Auditors Report, Portage County, American Histor Kent State University Library, Kent State University	ry Research Center, University Archives,
Federal Population Census of the United States,	Microfilm Center Kent State University
Kent, Ohio,	merorism center, kent state university,
History of Summit County William H. Perrin, Bas Chicago, 1881 Pes. 903-904.	skin & Barret, Historical Publishers
10 GEOGRAPHICAL DATA	
ACREAGE OF NOMINATED PROPERTY 1.5 ACTES (+/-)	
OTH REPERIORS	
A 1, 7 4 5,0 7,2,0 4,5 6,6 1,0,0 B ZONE EASTING NORTHING C	ZONE EASTING NORTHING
VERBAL BOUNDARY DESCRIPTION	
Beginning at the east edge of the driveway when I50 feet along the edge of the road, thence nor easterly 150 feet along the tree line, thence s the driveway to the point of beginning. The ar sents the land which visually contains the Dani	therly 330 feet along the tree line, the outherly 330 feet along the east edge of tea thus described (1.2 acres //-) repre-
LIST ALL STATES AND COUNTIES FOR PROPERTIES OVER	
The state of the s	and endough birds to a larger
CODE COUNT	
STATE CODE COUNT	nit and a line of the 153 and Transfer of the control of the contr
	THE BY ME CALLED
TI FORM PREPARED BY NAME / TITLE Chester V. Hamilton, Historian ORGANIZATION	REVISED BY: (June 4, 1985) Edward H. Adelman, Historical Architect
National Park Service, Cuyahoga	
STREET & NUMBER 15610 Vaughn Road	TELEPHONE
CITY OR TOWN	(216) 526–5256 STATE
Brecksville	Ohio 44141
12 CERTIFICATION OF NOMINATION	
STATE HISTORIC PRESERVATION OFFICE	ER RECOMMENDATION
YES_X NO	NONE
and the second of the second o	STATE HISTORIC PRESERVATION OFFICER SIGNATURE
In compliance with Executive Order 11593, I hereby nominate this pro Historic Preservation Officer has been allowed 90 days in which to pre evaluate its significance. The evaluated level of significance isNati FEDERAL REPRESENTATIVE SIGNATURE	perty to the National Register, certifying that the State
	DATE
FOR MPS WSE ONLY ! Unlinear Nature !	mp Cerrice June 18, 1985
I HENEBY CENTIFY THAT THIS PROPERTY IS INCLUDED IN THE NA	TIONAL REGISTER
Votrich Andrus	DATE 6/20/95
DIRECTOR OFFICE OF ARCHEOLOGY AND HISTORIC PRESERVAT	0,-0,2
ATTEST	DATE
KEEPEN OF THE NATIONAL REGISTER	
[18] 2018년 - 2018년 1일	

9 MAJOR BIBLIOGRAPHICAL REFERENCES



These drawings were prepared during the spring of 1983 by the following architectural students of Kent State University: Bob Orovets, Top McBride, and Craig Curtis. The originals are on file at Cuyahoga Valley National Recreation Area.



1/4"=1'0"

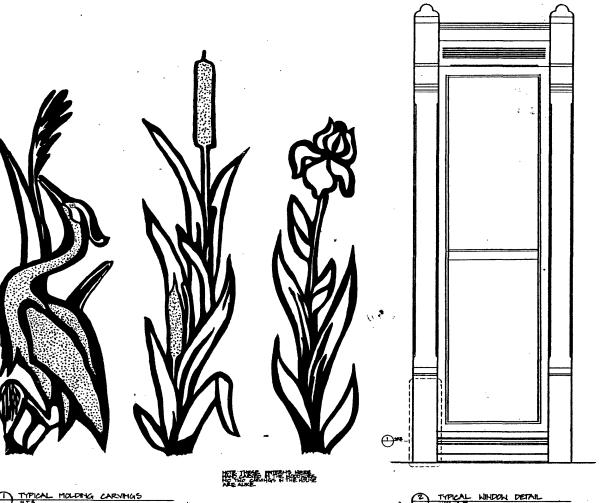
SUB SHEET NO DRAWN: DOD GROVETS TECH. REVIEW:

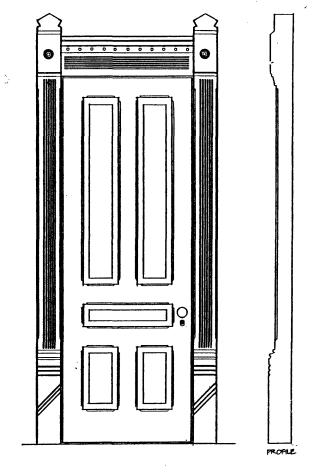
BASEMENT FLOOR PLAN

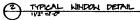
Existing Conditions Apple. 1982

PKG. SHEET

DANIEL TILDEN HOUSE
CUYAHOSA VALLEY NETTONIAL MELPEATICH ARE















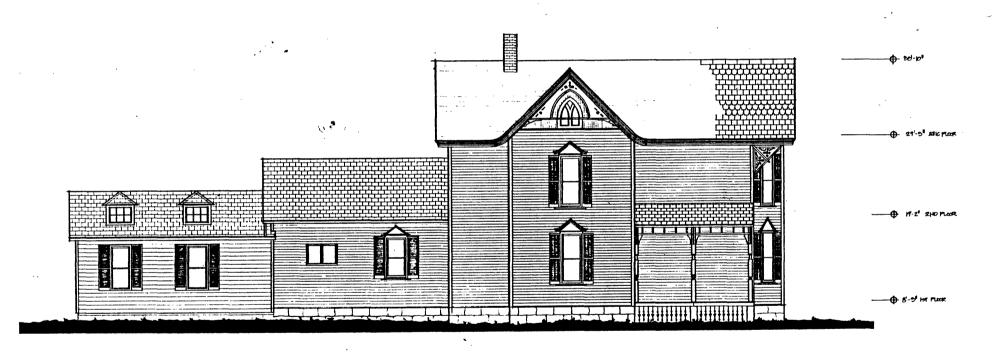
SUB SHEET NO. DRAWN: DOB DROVETS

TECH. REVIEW:

TITLE OF SHEET INTERIOR DETAILS EXISTING CONDITIONS APRIL, 1982

DANIEL TILDEN HOUSE CLYANDSA VALLEY NATIONAL RECREATION APEA

60,005 PKG. SHEET NO.



,"

DESIGNED: SUB SHEET NO DRAWN: CRAIG CURTING TECH. REVIEW:

DATE: /

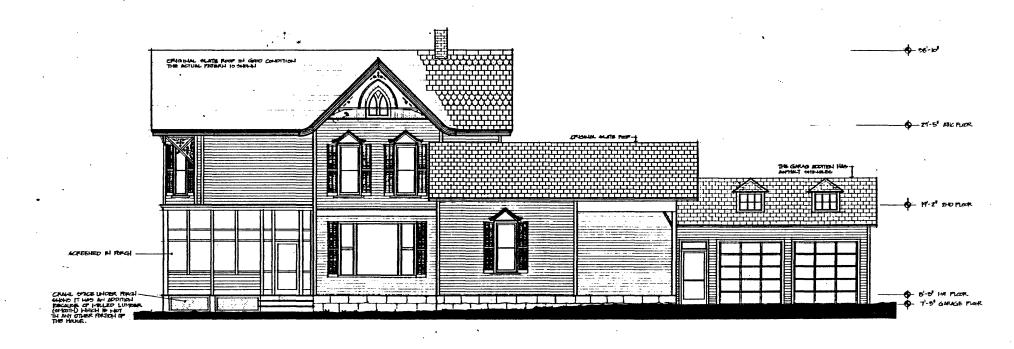
WEST ELEVATION

Existing Conditions April, 1982

DANIEL TEDEN HOUSE CUMMOGA VALLES RATIONAL RECREATION AREA

PKG. SHEET

1/4:1:0"



DRAWN: CRAIS CURTIS TECH. REVIEW: DATE: /

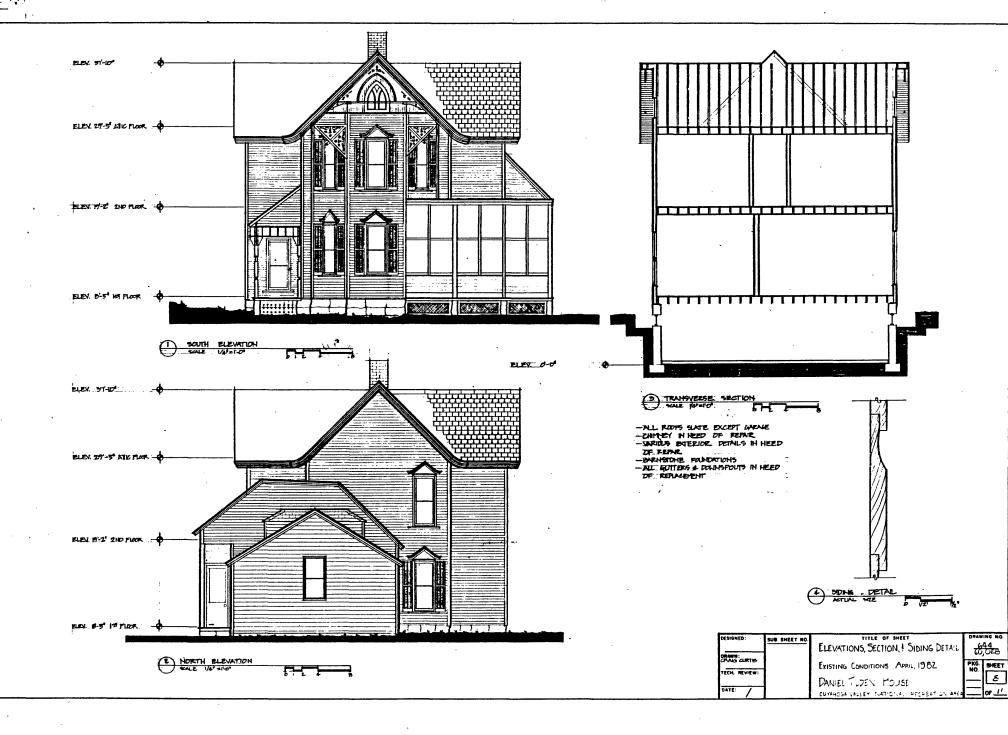
TITLE OF SHEET EAST ELEVATION

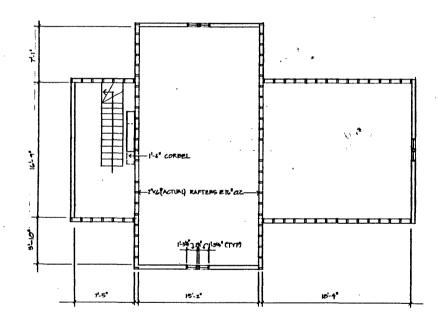
Existing Conditions Apple, 1982

DANIEL TILDEN HOUSE CHYANGE VALLEY NATIONAL RECLEATION ARE

PKG. SHEET

1/4.1.0"





TXIDT(ACTUAL) & IT O.G.

MAGONITY CHIMMET

WOOD STUTE PEARING WALLS

TO THE STAN

ROOF PRAMING PLAN

ATTIC FRAMING PLAN

1/4" . 1'-0'

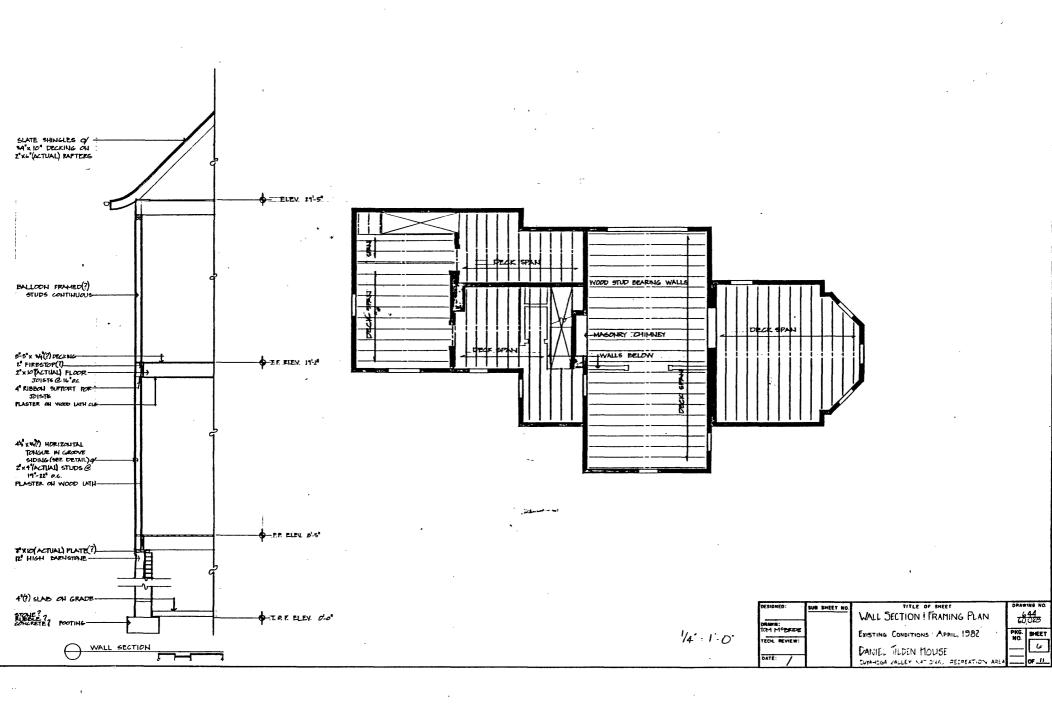
DESIGNED: SUB SI DRAWN: TOM MORIOE TECM. REVIEW: FRAMING PLANS
EXISTING CONDITIONS APRIL, 1982

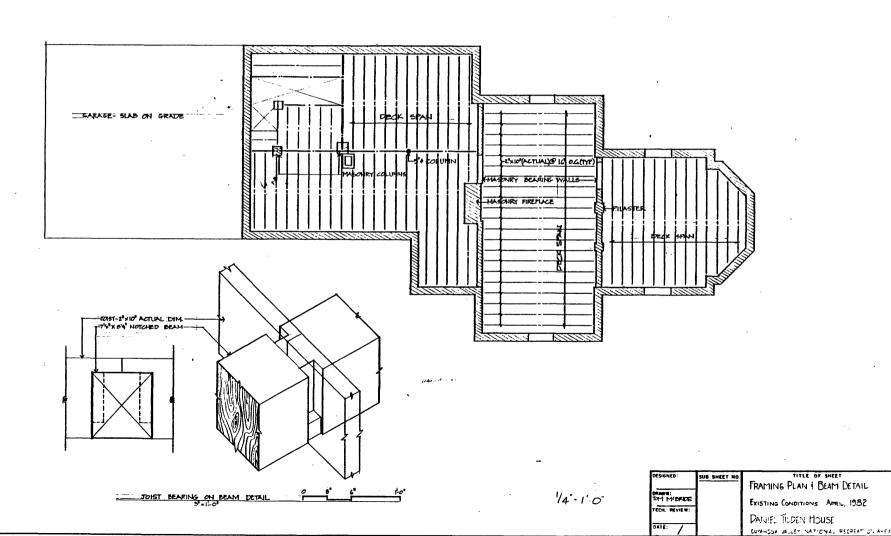
EXISTING CONDITIONS APPRIL, 1982

DANIEL TUDEN MOUSE
CUYAHOGA VALLEY NATIONAL PECPEATION AREA

PKG. SHEET 7 OF _____

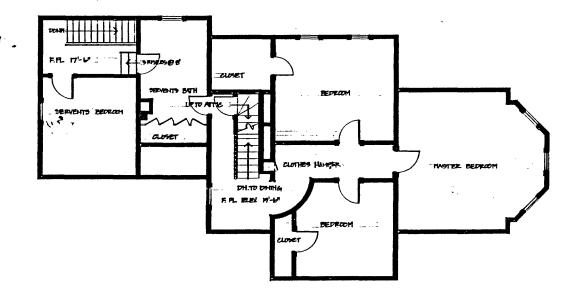
644 60,022





644 60,028

PKG. SHEET NO. 5

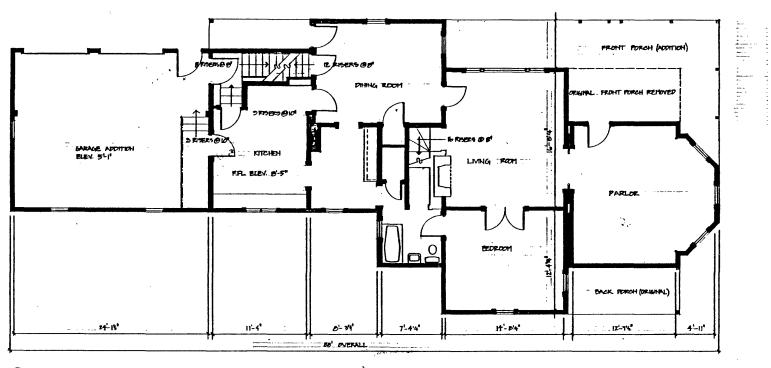


SUB SHEET NO. DRAWN: TOTH MEDITOR TECH. REVIEW:

SECOND FLOOR PLAN Existing Conditions April, 1982

DANIEL TILDEN HOUSE

PKG SHEET NO. 4



THEST FLOOR PLAN

1/4'-1'0"

DESIGNED:

DRAFTH:

TOTAL M'EXIDE

TECH MEVICE:

DATE:

DATE:

DATE:

TOTAL DESIGNED THE OF SHEET

FLOOR PLAN

EXISTING CONDITIONS APRIL, 1982

DANIEL TILDEN HOUSE

CUYANGGA VALLEY NATIONAL RELIFEATION AREA

CUYANGGA VALLEY NATIONAL RELIFEATION AREA

PKG. SHEET

